

Listing Information Packet

BUNCHGRASS LANE Walla Walla County, Washington

Price - \$1,195,000

Listed By:

Michael Fredrickson

mike@asapww.com WA Lic.#21009558 509-522-2272

This information is deemed reliable but not guaranteed. Under no circumstances should the information contained herein be relied upon by any person in making a decision to purchase any of the described properties. Be advised prospective purchasers to verify all information in regard to the property by their own independent investigation.

Associated Appraisers of Walla Walla, LLC 2 West Main Street Walla Walla, WA 99362 Firm #21010246

PROPERTY DESCRIPTION

Associated Appraisers of Walla Walla, LLC is pleased to present the offer for sale a vacant large-tract parcel located just west of Walla Walla in Walla Walla County.

Less than 10 minutes from downtown Walla Walla, this lot has a total of 65.21 acres and is ready for a showcase winery, dazzling event space, custom hobby farm and homesite to take advantage of the aesthetics that include views of the Blue Mountains and Mill Creek shoreline.

The lot is provided excellent access on its northern border by Old Hwy 12 as well as Bunchgrass Lane. Irrigation is provided from three well via buried mainlines. A shared use agreement is established with the adjacent six lot cluster development. An individual domestic water well will need to be drilled along with an individual on-site septic system. Electric is available. Currently the lot is in agriculture production. As this property is the resource parcel to the adjacent cluster development, it is unable to be further divided.





Facing West on Heritage Road – Property on the Left



Facing East on Old Hwy 12 Road – Property on the Right



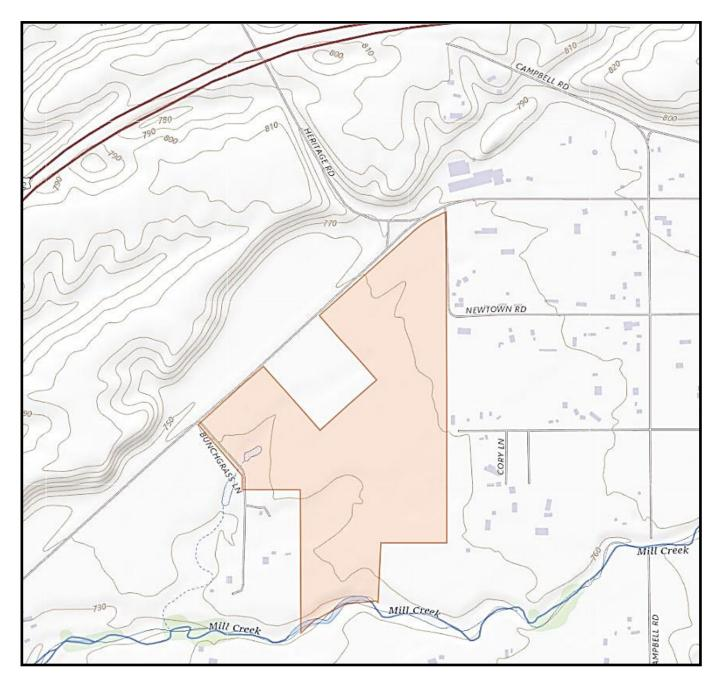
Mill Creek



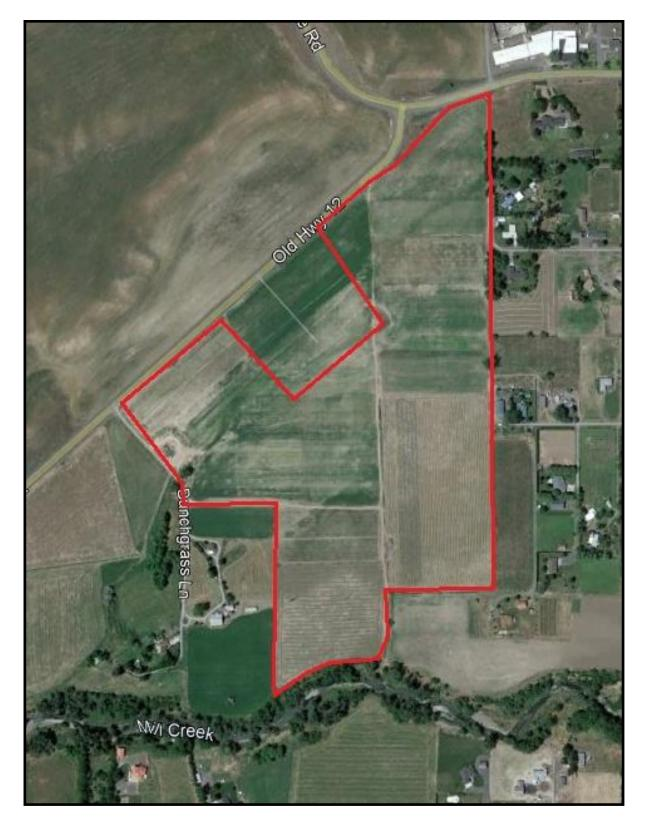
September 2023



Walla Walla County Assessor Topography Map

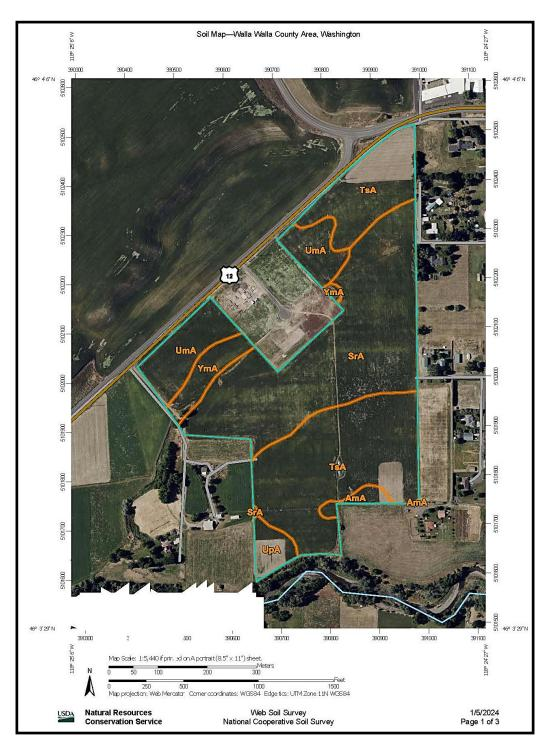


Google Maps



<u>Soils</u>

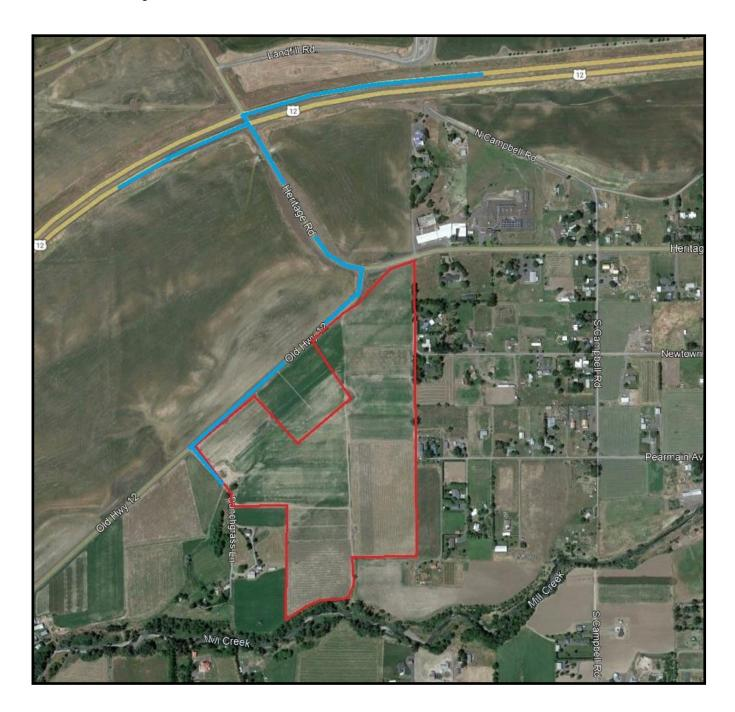
The lot is slightly sloping (primarily to the south) with an elevation of about 750 feet above sea level. The soil types are primarily Stanfield, Touchet, and Umapine silt loams, with average annual rainfall of 12 to 13 inches. These soils are common in the area.



Associated Appraisers of Walla Walla, LLC -

Driving Map

From Hwy 12, turn south on Heritage Road, turn right on to Old Hwy 12 Road, and the property is on the south side. Access to the property can be made from Bunchgrass Lane on the west side of the parcel.

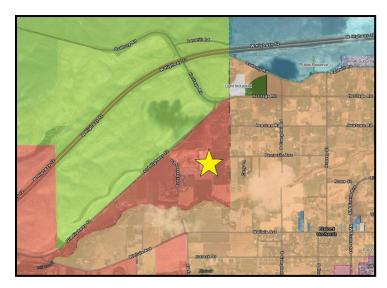


2023 ASSESSED VALUE AND TAXES

Parcel Number	Total Acres	Mkt Land	<u>Tax Land</u>	Improve.	RE Taxes
35-07-22-50-0007	65.21	\$ 454,880	\$ 71,640	\$ -	\$ 793.02

ZONING

While the lot is located in the Walla Walla County zoning designation Agriculture Residential 10 (AR-10), it is the Resource Parcel for an adjacent cluster development and cannot be further divided.



LEGAL DESCRIPTION

(From TitleOne Corp. Preliminary Commitment for Title Insurance)

Lot 7 of Lilac Subdivision, recorded July 19, 2021, in Book 7 of Plats, at page 104, under Auditor's File No. 2021-08744, records of Walla Walla County, State of Washington.